

SEYCHELLES MARINE SPATIAL PLANNING (MSP) INITIATIVE

ZONING PROPOSAL FOR THE SEYCHELLES EXCLUSIVE ECONOMIC ZONE

Date: 14 August 2014

Version: 2.0

Table of Contents

1.	Introduction and context
2.	Approaches to zoning4
3.	Zoning examples5
4.	Challenges for zoning6
5.	Zoning in the Seychelles6
	I. Brainstorming zoning needs6
	II. Considerations for zoning6
	III. DRAFT zoning process
	IV. Zoning area, scale and scope (Step 5)8
	V. DRAFT zoning objectives (Step 6)8
	VI. DRAFT zoning scheme: approach, types, objectives and names (Step 7)8
	VII. Implementation of zoning16
	VIII. Data and criteria for spatial extent of zones (Step 3 and 8)16
	IX. Compatibility matrix - SAMPLE (Step 9)
	X. Descriptions for uses (Step 8)
	XI. Recommended Uses tables - SAMPLE (Step 8)
6.	Acknowledgements
7.	Abbreviations and Glosssary
8.	Glossary20
9.	References







1. Introduction and context

Marine Spatial Planning (MSP) is a "public process of analyzing and allocating the spatial and temporal distribution of human activities in marine areas to achieve ecological, economic and social objectives that have been specified through a political process" (Ehler and Douvere 2009). It can be used in the context of ecosystem-based management¹ to address both human and ecosystem needs and move from a sector-by-sector to an integrated management approach. MSP varies regionally and by country because of the differences in public policies and legislation (TNC 2009). Marine areas may have different objectives and management agencies may use different combinations of tools, including zoning (Norse 2005).

A discussion about zoning and decisions for zoning terminology are helpful before embarking on analyses to resolve spatial designations because it is important to know how the spatial designations will or could be implemented. For example, are they being implemented through legal means, i.e., regulations or legislation, or will the spatial designations be implemented through voluntary, policy or non-legal means? What is the definition of the uses or activities? Who will implement zoning? The capacity of institutions and governments to manage zoning should be evaluated to ensure implementation. At this time, there is not the capacity within the Seychelles MSP Initiative to do a capacity needs assessment thus it would be considered for the next phase of planning, or as soon as resources can be allocated.

Zoning has its origins in terrestrial planning, for example community or urban planning. Zoning in urban areas is the mechanism used by local governments to regulate the use, density and location of uses that a landowner can put on a piece of land. In the ocean, property rights and ownership are more akin to strategic land use planning rather than regulating private parcels - common property resources managed by several jurisdictions. The marine environment is extremely dynamic, especially compared to terrestrial environments, thus zones may need to be developed to account for both temporal and spatial variability (Norse 2005). Long distances may separate uses in time and space so intensity and frequency also need to be considered.

Marine spatial planning that uses zoning based on legal designations will mean that draft spatial designations are to be implemented using regulatory measures and authorized through legislation. Comprehensive zoning, such as being undertaken in the Seychelles, differs from single-use based planning such as permitting though Acts, or only creating marine protected areas (Norse 2005; Young et al 2007).

The Seychelles Marine Spatial Planning (MSP) Initiative is a process focused on planning for and management of the sustainable and long-term use and health of the Seychelles Exclusive Economic Zone, a marine area covering 1,374,000km² and encompassing the Seychelles archipelago of 115 islands. The MSP Initiative is a Government-led process, with planning and facilitation of the Initiative managed by a partnership between The Nature Conservancy (TNC) and the Government of Seychelles (GOS) - United Nations Development Programme (UNDP) - Global Environmental Facility (GEF) Programme Coordinating Unit (PCU) - GOS/UNDP/GEF. Funding for the Initiative is being provided through a number of GOS/UNDP/GEF grants as well as an Oceans 5 grant awarded to The Nature Conservancy.

The Seychelles Marine Spatial Planning Initiative takes an integrated, multi-sector approach. The process will include input from the major sectors of the Seychelles which use the country's marine space such as

¹ Ecosystem-based management is an adaptive approach to managing human activities that seeks to ensure the coexistence of healthy, fully functioning ecosystems and human communities.







fishing, tourism, conservation and petroleum development in order to develop a holistic climate-smart multi-use design, integrating the new challenges created by climate change into planning and management efforts.

This multi-use design of the Seychelles MSP Initiative will serve as the basis for guiding the strategies and decisions of the Seychelles Conservation & Climate Adaptation Trust (SeyCCAT) established as part of the Government of Seychelles-led Debt-for-Climate-Change-Adaptation swap². Phase I of the MSP Initiative (February 2014 – June 2015) will produce zoning design options, zoning tools, and draft management strategies (a draft zoning map) as a basis for further development and implementation of the national multi-use plan.

Several marine processes are underway in the Seychelles including a GOS-UNDP-GEF project 'Strengthening Seychelles' Protected Area System through NGO management modalities¹³, led by Dr. Rebecca Klaus. The goal of the protected area project is to 'facilitate working partnerships between diverse government and non-government partners in the planning and management of the protected area system in Seychelles'. This protected area project will provide key outputs that will be useful for the Seychelles MSP Initiative, particularly for defining zones with objectives for biodiversity conservation, selecting new protected areas, and identifying potential conflicts amongst all uses. The process for incorporating the results of the Protected Area strategy and other planning processes underway in the Seychelles will be addressed by the MSP Initiative's Steering Committee as per the Initiative's governance model⁴.

Finally, there are government initiatives to promote sustainability in the Seychelles and other Small Island Developing States including the Blue Economy. The Seychelles have developed a concept paper for the Blue Economy⁵ (see glossary for definition) and the European Union recently announced the role of the Blue Economy to realise its goals for the Europe 2020 strategy⁶. The Seychelles is supporting the development of a 'blue economy' that will lead to a more inclusive global development agenda that emphasizes the economic growth potential of the seas while protecting maritime resources. In the Seychelles, on-going maritime security efforts can be matched by a focus on sustainability, resilience and responsibility, leading to economic prosperity for East Africa's coastal and island states⁷.

The Seychelles MSP Initiative, which includes zoning, is intended to incorporate, capture, or connect to other planning processes in the Seychelles (e.g., Outer Island Marine Spatial Planning), existing management plans for fisheries (e.g., Finfish Demersal Fishery Management Plan for the Mahe Plateau) and other uses, national initiatives and policies, and international obligations including the Debt-for-Climate-Change-Adaptation swap, the GOS-UNDP-GEF Protected Area Strategy and the Blue Economy. A list of initiatives is being undertaken by the Government of Seychelles to ensure harmonisation and

⁷ Seychelles Blue Economy: http://www.chathamhouse.org/event/blue-economy-seychelles'-vision-sustainable-development-indian-ocean







² MSP Initiative Overview: http://www.seychellesmarinespatialplanning.com

³ GOS-UNDP-GEF Protected Areas Strategy: http://www.pcusey.sc/index.php/top-media-menu/news-menu/84-news/74-new-protected-area-policy-for-seychelles

⁴ Seychelles MSP Initiative website: http://www.seychellesmarinespatialplanning.com/structure/

⁵ Government of Seychelles. 2013. Seychelles Concept Paper on the Blue Economy. September 2013. Unpublished report. 13 pp

⁶ European Union Blue Economy: http://ec.europa.eu/maritimeaffairs/policy/blue_growth/

integration with the MSP Initiative and to avoid any conflicts arising. If these or other important initiatives are not captured, please share your comments.

The purpose of this document is to provide a short background on zoning approaches, highlight some of the general approaches and challenges to zoning worldwide, summarise input from stakeholder engagement received to date on a vision for the Seychelles marine environment and planning needs. This document is a draft proposal for zoning in the Seychelles Exclusive Economic Zone. The draft proposal has been reviewed by the MSP Technical Working Group and is being presented to the Steering Committee for their review and approval for presentation and discussion with the stakeholder group at the Workshop #3 in August 2014. The draft zoning proposal will be used to develop draft zones using spatial data layers and non-spatial information from August - December. Zoning is an iterative process (see Section 7), and an ongoing aspect is to obtain the spatial locations for uses to support the development of zones and accompanying management plans. As information is provided to the MSP process, the zones will be reviewed and revised, as needed or where necessary.

2. Approaches to zoning

One of the first things to define in a zoning process is the type of zones, or defining your approach. Across the spectrum of marine and ocean plans around the world, the type and number of zones varies according to local needs, uses and activities, and enabling legislation and laws. Zones have been created to manage many activities including: recreation, education, research, cultural, park, military, mineral extraction, shipping-transport-transit, disposal, fisheries, oil and gas, cable infrastructure, anchorages-ports, fisheries, aquaculture, renewable energy, ship wrecks, and non-extractive commercial uses.

The number of zones or categories in a single marine plan has typically ranged from four to eight, with most plans having fewer than six zones in recent years. It is generally recognized that fewer zones are better than many zones for simplification of planning, management and compliance.

There are several approaches to zoning that may be appropriate for the Seychelles: use based, ecologically based, objective based and other.

a. <u>Use based</u>

- allocate uses based on existing or historic use patterns, or the status quo;
- use-based divisions such as fishing, transportation, marina;
- *single use divisions* where only one use in a particular area is permitted, all other uses are banned (likely fragile, rare, high value functions, irreplaceable areas);
- *dominant use* features a single, priority use but allow managers to permit uses compatible with the purpose of the zone or the dominant use;
- compatible use divisions combine uses that don't impede each other

b. **Ecologically Based**

- based on relative ecological importance of areas within the region, and inherent vulnerabilities of different habitats or species;
- allocate intensive use in areas that are already impacted;
- ensure neighbouring zones are compatible (transitions, buffers);

c. Objective Based

- objective-based divisions such as development, conservation, multi-use;
- determine highest or best use, which could include conservation or human uses;







• provisions can be written so as to preclude most exceptional uses, or to allow exceptional uses on a more regular basis depending on the balance needed between stability and flexibility;

d. Other characteristics

- vertical zoning can consider the water column, air shed and seabed separately;
- temporal zoning can vary by time of year, or be full time; or be temporary or permanent
- *proscriptive zoning* identifies what you cannot do. Limit the ability to set objectives enabling compatible activities;
- prescriptive zoning identifies what you can do and how. The tools also tend to be all or nothing. An activity is permitted or not. This limits the ability to set objectives for uses, to allow more flexibility to identify when an activity or use can occur.

3. Zoning examples

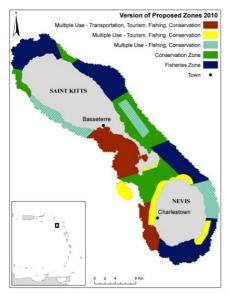


Figure 1. An example of a hybrid use-based and objective-based approach to zoning from St Kitts and Nevis, Caribbean (source: Agostini et al., 2010)

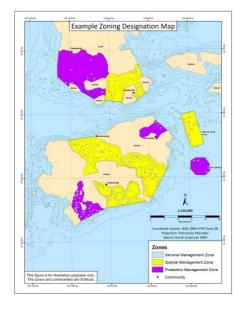


Figure 2. An example of an objective-based zoning approach from British Columbia, Canada. (source: MaPP 2013)







4. Challenges for zoning

When considering an approach, it is important to understand the challenges that may be present in the planning area to create and implement zoning. Generally speaking, zoning can be challenging to implement because of scientific, social and political obstacles (Agardy 2010 a, b). Some of these challenges arise due to:

- handling the technical, legal and political complexities of multi-objective ocean zoning;
- competing interests with different or conflicting values attached to specific locations;
- lengthy time horizons for formalising zones;
- zoning for a dynamic ecosystem;
- possible lack of legislative tools (e.g., laws, regulations);
- lack of legal flexibility;
- discussions on property rights and resource ownership (Eagle et al., 2008; Edwards 2008); and
- capacity to implement zones.

5. Zoning in the Seychelles

I. Brainstorming zoning needs

To begin the process of determining what types of zones are appropriate in the Seychelles, a brainstorming exercise was done during workshop #2 (May 2014) to create a list of possible zones types, zone names or zone categories based on the perception of the types of activities that need zoning in the Seychelles, or that would benefit from zoning. This zoning discussion built upon a future visioning exercise that was undertaken during workshop #1 (Feb 2014), an exercise that helps to clarify answers to the question of "what are you planning for?". The resulting list of possible zones or activities to be zoned was not filtered or edited, and served as information to develop a draft zoning approach and propose zone types for the Seychelles:

- Sustainable tourism zones
- Temporal closure zones
- Renewable energy harnessing zones
- Biodiversity habitat protection zones
- Fisheries zones
- (International) shipping lanes/zones
- Recreational zones
- Expansion zones for ecosystem services; areas that may become vulnerable in the future due to climate change effects like sea level rise e.g., mangroves.
- Extraction zones for petroleum, minerals and aggregates
- Cultural zones
- Reclamation zones
- Military zones (possibly in the future).

II. Considerations for zoning

In addition to names for zones or zone types, additional considerations were shared for the Seychelles MSP Initiative to consider while drafting a zoning proposal. The following Seychelles-specific considerations were generated during a group discussion at workshop #2 in May 2014:







- Harmonise and integrate the zones designated or proposed under the existing and revised Fisheries
 Acts and Protected Areas policy
- Recognise the specific characteristics of each of the outer islands, e.g., those with lagoons as well as the integration of sustainable tourism and artisanal fisheries.
- Consider ongoing uses and measures outside the Seychelles EEZ which may impact the ecosystems, species, processes and uses within it
- Use "best zones" instead of exclusion zones, as in best use areas.
- Highlight the gaps in marine data, but do not be stalled by these
- Reflect the practicality of managing zones given the size of the EEZ and the current limited capacity for both management and enforcement. This should be reflected in the management objectives.
- Consider potential future uses (such as renewable energy), climate change impacts and ecosystems services, bearing in mind the lack of data and uncertainty surrounding these uses.
- Balance uses and priorities, including overlapping of uses can be achieved through effective stakeholder consultation that draws on inputs from the proposed Technical Working Groups.
- Evaluate the benefits of no take areas and fishery closures as management tools.

III. DRAFT zoning process

Throughout the entire zoning process, consultation and input by all stakeholders is received as per the Seychelles MSP Initiative governance framework. The zoning process proposed for the Seychelles includes both spatial and non-spatial components and consists of multiple steps. Geographic boundaries of zones will be captured and the non-spatial management directions for uses and activities within the zone will be developed. While the zoning process steps appear sequential (listed below), it is intended to be an iterative process, as the steps do not always progress linearly. Several steps may be completed simultaneously, some steps may be only partly completed because information is missing or not available at this time, and steps can be repeated or revisited as new information becomes available. Currently, steps 1-3 are underway, and this document begins steps 4-9.

Draft zoning process:

- 1. Review existing plans, literature, guidelines for the Seychelles
- 2. Review global "lessons learned"
- Gather and review data layers for environment, existing human uses and activities, future
 potential uses and activities, cultural heritage, historical marine artifacts, governance and
 administration, and other sources relevant for the planning boundary
- 4. Develop a zoning process
- 5. Define zoning scale and scope
- 6. Draft zoning objectives
- 7. Decide upon zoning approach and develop names and types of zones
- 8. Clearly articulate criteria for defining the spatial extents of the zones
- 9. Develop spatial and non-spatial tools to support development of zones (e.g., compatibility matrix for uses and activities, web-based or interactive spatial tools to display data and sketch zone boundaries, Marxan or Marzone, Recommended Uses Table, definitions of marine uses and activities)
- 10. Analyse information and data for existing and future uses and activities
- 11. Draft zones, with management objectives and directions for each zone
- 12. Review and discuss with government, stakeholder and public
- 13. Assess, review and adjust zones and management directions.







IV. Zoning area, scale and scope (Step 5)

The Republic of Seychelles consists of 115 islands across 1,374,000 km² of ocean. The Seychelles archipelago is divided into two distinct geological collections: 1) the Mahe group of 43 granitic islands (with hills and mountains), and the outlying islands and 2) the coralline group of 72 or more islands that are at, or slightly above, sea level (Seychelles Statistical Bureau 2013). Zoning covers all of the marine waters (including species, habitats and ecological processes that support marine life) of the Seychelles EEZ, from 0-200 nautical miles (approximately, actual distance may be longer in some parts of the EEZ). The MSP blueprint, or draft design(s) for zones, will be small scale initially (i.e., large area, not much detail), and may be refined to larger scales (i.e., small area, detailed) as the MSP process develops, in particular for the Mahe Plateau. The planning scope is focused on seven major thematic sectors or uses, which are (in no particular order):

- Fisheries
- Tourism
- Marine Transportation and shipping (local and international)
- Renewable energy
- Biodiversity conservation
- Cultural heritage
- Extraction (petroleum, mining, aggregates, non-renewable energy).

V. DRAFT zoning objectives (Step 6)

Developing objectives for zoning clarifies the overall intention of the zones. These objectives can be used during implementation to measure the performance, or success, of the plan to achieve the intended benefits. The benefits of zoning are many, and include reducing spatial and temporal conflicts between existing and future uses, increasing business certainty, increasing business efficiencies for tenures, permits or licenses, and protecting social, cultural and ecological values or areas.

Draft objectives for zoning in the Seychelles EEZ:

- Reduce spatial conflicts among uses
- Identifying management directions for all uses
- Provide overall guidance for resource managers to increase business certainty and increase business efficiency in the Seychelles marine environment.
- Identify areas for enhanced management for cultural, ecological, and social objectives.

VI. DRAFT zoning scheme: approach, types, objectives and names (Step 7)

The proposed zoning approach for the Seychelles is to use a hybrid of "objective" and "use" based zoning, with an emphasis on identifying and defining objectives and then specifying targeted uses (see Section 2). This approach is proposed for several reasons. Firstly, a use-based approach requires quite a lot of data in order to delineate zones. At this point in the planning process, data layers for uses and activities are relatively sparse thus it is not possible to allocate space based on specific uses alone. Secondly, the vision for the Seychelles is to plan is for existing and future uses. By using an objective based zoning approach, it will be flexible enough to include existing uses and possible future uses; zoning will be able to adapt over time to as yet unforeseen activities. Finally, an objective-based approach clearly emphasizes or identifies to the marine users, public, and resource managers the purpose of the zone. Management, enforcement and regulation of the zone can be mandated by the primary objective rather than by each individual use.







Zoning is a process with two components: spatial and non-spatial. The spatial aspects of zoning are often what people think of first however, zoning requires more than geographic boundaries on a chart or map – zoning requires management directions and/or objectives for each zone that addresses questions that will arise from users such as: What is the objective of the zone? What activities are permitted, allowable or recommended in the zone? Are they are any activities that are excluded? How is the zone regulated or enforced? Who will implement the zones? The Technical Working Group noted that the capacity of institutions and governments to manage the zoned areas needs to be evaluated since there is no use zoning if capacity for implementation is lacking. At this time, there is insufficient capacity within the planning process to conduct a capacity needs assessment and is something that can be planned for the next phase of planning, or as resources are identified by the Government of Seychelles.

For the MSP Initiative, five zone types are proposed. At this time, the zones are labeled A through E, with suggested names and alternatives. Zone names will be created based on input from the Technical Working Group, Steering Committee, stakeholders and scientific or technical advisors to the process. The zone types were developed after careful consideration of advice from the stakeholder workshop in May 2014, Technical Working Group workshop in July 2014, as well as review of marine plans around the world, consideration of the challenges in implementation and governance, lessons learned from other processes, emerging economic opportunities, climate change adaptation, conservation, and balancing innovation with practicality.

In summary, the five zones proposed for the Seychelles EEZ include:

- minimising conflicts between or among uses and activities, now and in the future
- providing business certainty, now and in the future
- maximising opportunities for sustainable marine uses (e.g., fisheries, tourism, recreation)
- identifying links to national policy and international obligations (e.g., Blue Economy)
- identifying links to parallel planning processes in the Seychelles (e.g., UNDP Protected Area Strategy and SFA Fisheries Management Plans)
- objectives for food security and fisheries
- objectives for essential services and marine infrastructure
- objectives for biodiversity, marine conservation and fisheries replenishment zones
- objectives for ecosystem services
- objectives for non-renewable development
- objectives for tourism, recreation and culture

At this time, it is recommended that zones encompass the 3-dimensional space of the ocean, from the sea surface to the seabed. In other words, there are not multiple zones at various depths or vertical zoning. The advantage of having one zone from the surface to the sea floor is primarily for implementation. Zoning for the airshed above the ocean or in adjacent valleys is not recommended at this time, but could be considered in the future to address greenhouse gases, or air pollution, that affect the ocean and human communities.

The following are five proposed zones for the Seychelles EEZ, with suggested names, draft objectives and targeted uses (Table 1). The suggested names, objectives, sample management conditions, targeted uses, potential future uses and considerations are all provided for context and discussion during the review of this zoning proposal. A short list of targeted uses is included to reflect the activities that the zone is meant to plan for specifically based on the draft objective – as the objective is changed, the







targeted uses may change. In addition, there will be allowable or compatible uses that could occur in a zone and still allow the Government of Seychelles to meet the objective(s) of that particular zone. The additional uses and activities that may be compatible or allowed are 'To Be Determined' (TBD) and in the coming months can be identified with the development of draft Compatibility Matrix (Section 14), Recommended Uses and Activities tables (Section 15) and discussions within the MSP process.

Table 1. Proposed zones for the Seychelles EEZ (draft version 2.0)

Zone	Suggested Name	Objective	Targeted Uses (alphabetical)
Α	Food Security and Fisheries Zone	To allocate space and guarantee access for food security, foreign exchange earning, and income generation from fisheries.	 Fishing - industrial (longline and purse seine) Fishing - semi-industrial Fishing - artisanal (trap, net, beach seine, handline, etc.) Marine Aquaculture
В	Biodiversity and Replenishment Zone	To allocate space for conserving and sustaining marine biological diversity and fisheries replenishment.	BiodiversityCultural heritage
С	Multi-use Zone: Marine Services and Infrastructure	To allocate space (identify the footprint) for industrial infrastructure.	 Disposal at-sea sites Ferries Maritime security Ports, marinas, harbours Reclamation areas Renewable Energy - wind Shipping lanes Telecommunications Waste Management
D	Non-Renewable Energy Zone	To allocate space (identify the footprint) for non-renewable developments.	Mining - minerals and aggregates Non-renewable energy - petroleum
E	Multi-use Zone: Tourism, Recreation and Culture	To allocate space to maximise opportunities for sustainable tourism, recreation and appreciation of culture.	 Coastal accommodation Fishing - recreation Fishing - sport Public recreation Seychelles Culture Tourism

Zone A [insert name]

Suggested name: Food Security Zone

Other suggestion: Fisheries and Aquaculture Zone

The primary objective of this zone is to allocate space and guarantee access for food security, foreign exchange earning, and income generation from fisheries.

The objective provides business certainty now and in the future for fisheries and aims to minimise existing or future conflicts between fisheries and other marine uses or activities. The management plan for this zone is intended to be developed in conjunction with the Seychelles Fishing Authority fisheries management plans (e.g., Finfish Demersal Fishery Management Plan for the Mahe Plateau) and be consistent with international agreements, laws and policies that pertain to fisheries and sustainable management in the Seychelles and Western Indian Ocean (e.g., Indian Ocean Tuna Commission, International Convention on Migratory Species, Blue Economy).

Sample Management conditions







- Use would have a management plan in place, or being drafted, to demonstrate sustainability or commitment to the blue economy approach; use does not erode or destroy ecological integrity or ecosystem services.
- Compliance with all existing federal Acts, regulations and policies including permitting, licenses, and fees.

Targeted uses:

- Artisanal fishing (trap, net, beach seine, handline, etc.)
- Industrial fishing (longline and purse seine)
- Marine Aquaculture
- Semi-industrial fishing
- etc.

Potential future uses

- Fishing new gear types or species
- Marine Aquaculture new species or locations

Compatible and/or Recommended Uses:

- Maritime Security
- TBD

Considerations in developing this zone:

- Fishing recreation
- IUU fishing (illegal, unreported, unregulated)
- Piracy
- · distribution and mapping of migratory species
- dynamic nature of fishing for pelagic species
- overlap with conflicting uses
- etc.

Zone B [insert name]

Suggested name: Marine Protected Area Zone

Other suggestions: Conservation Zone, Biodiversity and Replenishment Zone, Protection Zone

Note: the GOS-UNDP-GEF Protected Areas Strategy project will provide key information for the development of this zone. The management plan for this zone is intended to be developed in conjunction with existing Protected Areas policy and law, the Fisheries Bill, and other current initiatives.

The primary objective of this zone is to allocate space for conserving and sustaining marine biological diversity and fisheries replenishment within the Seychelles EEZ including ecological processes, genes, species, populations and habitats. The secondary objective of this zone is to plan for climate change adaptation as per commitments in the debt-for-climate adaptation swap, with a strong focus on carbon sinks. Climate change is relevant for all marine waters in the Seychelles and for all possible zones. It is named here specifically because of the strong connections between climate change adaptation and managing species and habitats for a biodiversity and fisheries objective.







This zone is proposed to meet the Seychelles objectives for marine protected areas and is an important component for climate change adaptation and Seychelles initiatives to support this (e.g., Dept-for-Adaptation swap⁸). Marine protection zones may also be used to address and manage for ecosystem services however this will need more discussion to determine if the protection zone is the best place for an ecosystem services objective. In this zone, "replenishment" areas may be identified to conserve, replenish or restore economically valuable fish populations. Replenishment zones may include temporary reserves that limit harvesting or disturbance, as well as areas identified for their value to serve as sources for recruitment and spill over.

In this zone, the International Union for the Conservation of Nature (IUCN) categories for marine protected areas (Dudley 2008; Day et al, 2010) may be used to identify the level of protection once objectives for this zones, or the individual areas within this zone, are determined. The recommendations by the IUCN are to not determine the zone based on uses however the IUCN categories are sometimes used for guidance in defining areas and the level of protection that will be achieved. decisions that need to be made for this zone type include whether this zone does or does not include existing marine protected areas, or proposes new marine protections. Also, whether all areas in this zone must be considered for legal protection, or can they be managed using other tools?

Sample Management conditions

- Uses must not erode, harm, destroy or degrade biological diversity.
- Allowable uses will be permitted in consultation with appropriate agencies and regulatory authorities.
- Tourism activities are integrated into this zone taking into account the compatibility of specific activities with conservation areas, and fisheries replenishment areas.

Targeted uses:

- Biodiversity
- Cultural heritage

Possible uses that might be compatible with a biodiversity or fisheries replenishment objective

- Public recreation
- Restocking adjacent areas (for fisheries)
- Subsistence fisheries
- Tourism (incl. fishing)
- etc.

Potential future uses:

- Biotechnology (e.g., biomedical)
- Carbon sinks
- Education
- Oxygenation
- Research

⁸ MSP Initiative overview: http://www.seychellesmarinespatialplanning.com







etc.

Compatible and/or Recommended Uses:

- Marine Aquaculture (may be conditional)
- TBD

Considerations:

- no-take areas
- identifying and managing for ecosystem services consistent with this zone?
- buffer zones with neighbouring zones
- management of MPA: legal tools or other options
- overlap with conflicting uses
- migratory species and international obligations,
- etc.

Zone C: [insert name]

Suggested name: Infrastructure Zone

Other suggestion: Multi-use Zone: Marine Services and Infrastructure; Essential Services Zone

The objective of this zone is to allocate space (identify the footprint) for industrial infrastructure.

The uses in this zone are not easily moveable, tend to be fixed in permanent or predictable locations or routes, and tend to be regulated by national or federal authorities. Ports in the Seychelles include a large expanse of sea area and marine transportation routes. Renewable energy is included in this zone because the renewable energy technology and associated infrastructure tend to be long-term and fixed in space (e.g., wind turbines, transmission cables). The Seychelles national goal is for 15% of energy to come from renewable sources by 2030⁹. The general intent is to target uses within existing areas such as those located on the east coast of Mahe, Baie Ste Anne, and La Digue.

This zone provides business certainty now and in the future for industrial activities primarily from the public sector and government, that support the Seychelles economy and community infrastructure. The purpose of this zone is to minimise existing or future conflicts between marine infrastructure and other marine uses or activities. The uses in this zone tend to be fixed in location. Infrastructure, such as hotels, that is needed for the private sector is targeted in Zone E [Multiple Use Zone].

Sample Management conditions

Uses are permitted in this zone according to their consistency with the objective.

Targeted uses

- Disposal at-sea and dredging
- Ferries
- Maritime security (e.g., Coast Guard, docks)
- Ports, marinas, harbours

⁹ Masdar Port Victoria Wind Power Project in Seychelles: http://www.masdar.ae/en/media/detail/seychelles-wind-farm







- · Reclamation areas
- Renewable Energy wind
- Shipping lanes international and local
- Telecommunications
- Waste Management
- etc.

Potential future uses:

- Utilities desalination plants
- Ports new uses

Compatible and/or Recommended Uses:

TBD

Considerations

- marine pollution or sedimentation transport that may affect uses outside this zone
- buffer this zone for incompatible uses or activities
- Renewable energy could expand offshore. Renewable energy is normally located near the coast however proposals under the Ocean Thermal Energy Conversion (OTEC) project are considering pumping cold water from depth, an activity that would be located on the edge of the Mahe plateau.
- No harvesting or extraction in this zone could lead to a potential conflict as this area covers the
 east coast of Mahe which is important for artisanal fishery for multiple species with extensive
 fishing off these areas.
- Some activities may be allowed seasonally
- etc.

Zone D: [insert name]

Suggested name: Non-Renewable Energy Zone

Other suggestion: Multi-use Zone: Non-Renewable Energy and Mining

The objective of this zone is to allocate space (identify the footprint) for non-renewable developments such as petroleum and gas extraction and mining.

This zone would create business certainty now and in the future and minimise conflicts between the petroleum industry and other uses. The zone's objectives and management plans would link or connect to Seychelles national policies for petroleum development including exploration and transportation. The uses in this zone are large-scale, are not easily moveable, depend on exploration to locate economically viable opportunities for extraction, and tend to be regulated by national or federal authorities.

Sample Management conditions

 Compliance with all existing federal Acts, regulations and policies including permitting, licenses, and fees

Targeted uses:







- Mining minerals and aggregates
- Non-renewable energy petroleum

Potential future uses:

- Mining deep sea
- Non-renewable energy natural gas
- Shipping LNG (liquefied natural gas)
- Shipping petroleum
- Petroleum exploration offshore

Compatible and/or Recommended Uses:

TBD

Considerations

- overlap with conflicting uses
- existing licenses and tenures
- seismic exploration results, including in areas 2,000 m depth
- marine pollution that may affect uses outside this zone
- assigned/leased oil exploration zones on the central Mahe plateau
- PetroSeychelles areas for oil prospecting (see website)
- upstream and downstream effects of activities
- etc.

Zone E: [insert name]

Suggested name: Multi-use Zone: Tourism, Recreation and Culture

Other suggestion: Special management Area for Tourism, Culture and Recreation

The objective of this zone is to allocate space to maximise opportunities for tourism, recreation and appreciation of culture.

The zone would create business certainty and protect non-economic values now and in the future for tourism, recreation, and culture. Some uses in this zone are seasonal and locations may need to be secured to ensure opportunities are maintained from year to year at the time when the marine resources are used.

Sample Management conditions

• Uses are permitted in this zone according to their consistency with the objective.

Targeted uses:

- Coastal accommodation
- Fishing recreation
- Fishing sport
- Public recreation (local population)
- Seychelles Culture







- Tourism
- etc.

Potential future uses:

TBD

Compatible and/or Recommended Uses:

TBD

Considerations

- existing licenses and tenures
- local tourism
- recreation by the Seychelles public vs. recreation by tourists
- recreation and sports fishing do they belong with tourism or fisheries?
- recreational fishing is nearshore and sport fishing is both nearshore and 5 nm off the dropoff.
- socio-economic impact of sports fishing relative to recreation fishing
- include artisinal fisheries in this zone
- etc.

VII. Implementation of zoning

Developing an implementation plan is an important component of a marine spatial planning process. An implementation plan typically covers several topics including governance, financing, monitoring, and evaluations. Some ideas for implementation relative to zoning were suggested by the MSP Technical Working Group in July 2014:

- Establish a process that would monitor the implementation status of each zone periodically to ensure that each zone is meeting its intended.
- The capacity of institutions /government to manage the zoned areas needs to be evaluated since there is no use in zoning if capacity for implementation is lacking. It was assumed that a capacity need assessment would be part of the process even at this early stage; a capacity assessment would be useful during the MSP process

VIII. Data and criteria for spatial extent of zones (Step 3 and 8)

The spatial locations of uses are needed in order to proceed with developing a draft zoning map for the Seychelles. The ecological and socio-economic members of the Technical Working Groups are asked to contribute spatial locations for their uses during and after the workshop on July 9, 2014. The MSP Technical Team is interested in the areas or locations that are important for uses, as well as areas with known or potential conflicts between uses. It is also helpful to know what areas are not important to uses, or never used, to specify that overlap between certain activities will not occur in geospatial analyses. If areas or locations cannot be specified, perhaps there are proxy data that can be used to identify important or high priority locations, for example, coral reefs for certain fisheries or tourism activities.

Some general criteria for defining the spatial extent of zones and design considerations for zoning include but are not limited to:







- jurisdictional boundaries
- existing spatial plans
- existing uses
- local knowledge
- targets (what percentage of the EEZ will the zone cover?)
- shape (are the lines straight? do they follow bathymetry or other features?)
- buffers (will zones need a buffer? which ones?)
- overlap (will zones overlap existing zonation or spatial regulations?)
- intensity (how intense is the use?)
- frequency (how often is the use?)
- temporal (when does the use occur?)
- spatial (where does the use occur?)

IX. Compatibility matrix - SAMPLE (Step 9)

To begin drafting a zoning map, compatibilities between uses must be identified and articulated. The level of compatibility can be articulated simply as yes or no, or be provided on a relative scale from compatible, to incompatible, or by using high, medium, low (Table 2). A draft compatibility matrix for the Seychelles is displayed below (Table 3). The draft matrix was developed by reviewing information from the Seychelles, examining matrices from other geographies (e.g., Caribbean, Canada, USA), and with input from the MSP Technical Working Group in July 2014 - the matrix is still in draft form. More input is needed to complete the matrix and understand the relationships between existing and potential future activities. It is possible that some uses do not overlap in space (or time), and either "no overlap" can be used, or N/A for not applicable. Once compatibilities are identified, or approximated, decision-support tools can be used, such as Marxan or Marxan with Zones (Ball et al. 2009) can be employed to begin drafting a map with the spatial layers that are relevant for each activity. If spatial information is not available, it is very difficult to incorporate the activity into the zones. In these cases, proxy information may be available or expert input from the Seychelles may be needed to provide the best available information.

Table 2. Compatibility matrix for the Grenadines, showing relative compatibility by colour code (source: Baldwin 2012).

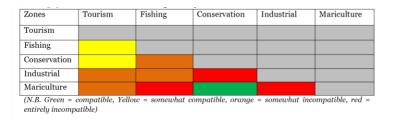








Table 3. Draft compatibility matrix for the Seychelles EEZ, showing relative compatibility by colour code. See MS Excel spreadsheet for larger format.

version: 2.1	Date: 14 August 2014																							
TI: : 0045T (/: :					,										,.									
This is a DRAFT for discussion purposes only. This draft has not been approved by the Seycl		ensure	accur	acy ar	ia pro	per re	preser	tation	oj tne	e uses,	activi	ties, a	na tne	ır aeji	nition	S.								
This draft has not been approved by the Seych	ienes wise mitiative.																							
Draft Zone Types	Targeted Uses and Activities by Draft Zone Types (italics indicates a new use added in Jul-Aug 2014; f = future use)	Artisanal	Industrial tuna	Marine Aquaculture	Semi-industrial	Biodiversity	Fisheries Replenishment	Climate change adaptation	Disposal-at-sea Sites	Ferries	Ports, Harbours, Marinas	Reclamation	Renewable Energy: wind	Shipping: International	Minerals and Aggregates	Natural Gas Exploration	Shipping: Petroleum	Petroleum extraction	Public recreation	Recreation	Seychelles Culture	Sport fishing	Tourism	Conservation
Food Security - Fishing	Artisanal																							
Food Security - Fishing	Industrial tuna																							
Food Security - Fishing	Marine Aquaculture		N/A																					
Food Security - Fishing	Semi-industrial		TBD																					
Biodiversity and Replenishment	Biodiversity protection																							
Biodiversity and Replenishment	Fisheries replenishment																							
Biodiversity and Replenishment	Climate change adaptation																							
Multi-use Zone: Marine Services and Infrastructure	Disposal-at-sea Sites	?		?	?			?																
Multi-use Zone: Marine Services and Infrastructure	Ferries							?	?															
Multi-use Zone: Marine Services and Infrastructure	Ports, Harbours, Marinas							?	?															
Multi-use Zone: Marine Services and Infrastructure	Reclamation							?	?	N/A														
Multi-use Zone: Marine Services and Infrastructure	Renewable Energy: offshore wind (f)		N/A					?	?	N/A														
Multi-use Zone: Marine Services and Infrastructure	Shipping: International							?	?															
Non-Renewable Energy	Mining: Minerals and Aggregates (f)								?	N/A														
Non-Renewable Energy	Natural Gas Exploration (f)								?	N/A					?									
Non-Renewable Energy	Shipping: Petroleum (f)								?															
Non-Renewable Energy	Petroleum Development								?	N/A						?								
Multi-use Zone: Tourism, Recreation and Culture	Public Recreation		N/A						?							?								
Multi-use Zone: Tourism, Recreation and Culture	Recreation							?	?							N/A								
Multi-use Zone: Tourism, Recreation and Culture	Seychelles Culture							?								?								
Multi-use Zone: Tourism, Recreation and Culture	Sport fishing					?		?	?															
Multi-use Zone: Tourism, Recreation and Culture	Tourism					?	?	?								?								
Multi-use Zone: Tourism, Recreation and Culture	Conservation					Н	Н							М		?							М	
KEY																								
compatible	High																							
somewhat compatible	Medium																							
somewhat incompatible	Low	i																						
incompatible	No																							
No overlap	N/A	i																						
ino orenap																								

X. Descriptions for uses (Step 8)

Another planning tool that is developed during zoning is a list and description for each use or activity that is included in the compatibility matrix and zone types. A Master List of Uses and Activities is being developed and the MSP Technical Team is looking to the Government of Seychelles, MSP Technical Working Groups, stakeholder engagement workshops and others to assist with providing the correct terminology and descriptions for all of the uses that are included in the draft Seychelles marine plan (see: 'Draft Master List of Uses and Activities' report).

XI. Recommended Uses tables - SAMPLE (Step 8)

Once the zone types are determined, and the primary objective, targeted uses and management conditions drafted, other allowable are identified for each zone type. This information can be displayed in a 'Recommended Uses Table' (for example, see Table 4). A sample table has been created for illustrative purposes only; the MSP Initiative will develop the tables once the zones are described.





Table 4. Sample 'Recommended Uses Table' that identifies allowable activities by zone type, a planning tool that assists with developing management plans as well as regulation, enforcement and compliance for each zone.

Suggested Zone Name (version 1.2)	Blue Economy Zone	Protection Zone	Infrastructure Zone	Ecosystem Services Zone						
Activity	A	В	С	D						
Biodiversity Conservation	Allowable	Allowable	Allowable	Allowable						
Ferries	Conditional	Conditional	Allowable	Conditional						
Fishing - industrial tuna	Conditional	Not Allowable	Conditional	Not Allowable						
Fishing - nearshore	Conditional	Conditional	Conditional	Conditional						
Fishing - recreation	Conditional	Conditional	Allowable	Conditional						
International shipping	Conditional	Not Allowable	Allowable	Not Allowable						
Marine Aquaculture	Conditional	Not Allowable	Conditional	Conditional						
Marine Protected Areas	Not Allowable	Allowable	Allowable Conditional							
Minerals and Aggregates	Conditional	Not Allowable	Conditional	Not Allowable						
Petroleum extraction	Conditional	Not Allowable								
Public recreation	Allowable	Conditional								
Reclamation	Allowable	Allowable	Conditional	Conditional						
Renewable Energy	Conditional	Conditional	Conditional	Conditional						
Seychelles Culture	Allowable	Allowable	Conditional	Allowable						
Sustainable Tourism	Allowable	Conditional	Conditional	Allowable						
Research	Allowable	Allowable	Conditional	Allowable						
Required	Use or activity is specifically	_	••							
Allowable	Use or activity is compatible									
Conditional	Use or activity is conditionally compatible with the objective of the zone. Management directions would describe the conditions. Use or activity is not compatible with the objective of the zone									
Not Allowable										
Not Applicable	The use or activity does not occur now or into the foreseeable future (1-20 years									
The second secon										

6. Acknowledgements

The contents and ideas contained within the draft Zoning Proposal were developed as a result of the discussions and comments during MSP stakeholder meetings in Feb and May 2014. A draft Zoning Proposal was developed and presented to the MSP Technical Working Group in July 2014 for review and input (version 1.1). The draft proposal was revised and presented again to Technical Working Committee for review and input (version 1.2) prior to submission to the Steering Committee. The draft proposal was revised based on Technical Working Group input and presented to the MSP Steering Committee in August 2014 (version 1.3) The draft proposal was revised based on Steering Committee input and recommendations and is being presented to the stakeholder committee in August 2014 (version 2.0).

7. Abbreviations and Glosssary

Abbreviations

EBM - Ecosystem-based Management

GEF - Global Environmental Facility

GOS - Government of Seychelles

IPCC - Intergovernmental Panel on Climate Change

IUCN - International Union for the Conservation of Nature

MPA - Marine Protected Area

MSP - Marine Spatial Planning





NGO - Non-Governmental Organisation

PCU - Programme Coordinating Unit

SeyCCAT - Seychelles Conservation & Climate Adaptation Trust

SIDS - Small Island Developing States

TNC - The Nature Conservancy

UNDP - United Nations Development Programme

8. Glossary

Airshed - An area where the movement of air (and thus air pollutants) can be hindered by local geographic features such as mountains, and by weather conditions (British Columbia 2014). An airshed is a geographic area within which air pollutant concentrations tend to be similar and pollutants do not tend to mix with those in adjoining airsheds (except during windy periods) (Nelson City Council 2014).

Biodiversity - means the variability among living organisms from all sources including, inter alia, terrestrial, marine and other aquatic ecosystems and the ecological complexes of which they are part; this includes diversity within species, between species and of ecosystems (CBD 1992).

Blue Economy - A developing world initiative pioneered by the Small Island Developing States and relevant to all coastal states and countries with an interest in waters beyond national jurisdiction. The Blue Economy paradigm goes far beyond the concept of ocean-based economies to constitute a sustainable development framework for developing countries addressing equity in access to, development of and sharing of benefits from resources; offering scope re-investment in human development and the alleviation of crippling national debt burdens. The Blue Economy espouses the same desired outcome as the Rio +20 Green Economy initiative namely: "improved human well-being and social equity, while significantly reducing environmental risks and ecological scarcities (UNEP 2013; Seychelles 2013). Fundamental to this approach is the principle of equity for developing countries. At the core of the Blue Economy is the de-coupling of socioeconomic development from environmental degradation. For more information, see the Seychelles Concept Paper on the Blue Economy 2013 and the Blue Economy, Abu Dhabi Declaration 2014.

Carbon Sink - natural systems that absorb or take up carbon and store it. Plants are natural carbon sinks, taking up carbon dioxide during photosynthesis. The process by with natural sinks remove carbon dioxide from the atmosphere is called carbon sequestration. Carbon sequestration can also refer to a mitigation technique to store carbon dioxide and/or other forms of carbon to defer or avoid climate changes (e.g., iron fertilisation and ocean storage).

Climate change adaptation - Adjustment in natural or human systems in response to actual or expected climatic stimuli or their effects, which moderate harm or exploit beneficial opportunities (IPCC 2007)

Compatibility matrix - A commonly used planning tool to assist planning bodies and decision-makers in determining whether a use, or activity, should occur in a geographical area or space (Ehler and Douvere 2009).

Conservation - The maintenance or sustainable use of the Earth's resources in order to maintain ecosystem, species and genetic diversity and the evolutionary and other processes that shapes them (CBD 1992).







Ecosystem-based management - Ecosystem-based management is an adaptive approach to managing human activities that seeks to ensure the coexistence of healthy, fully functioning ecosystems and human communities. The intent is to maintain those spatial and temporal characteristics of ecosystems such that component species and ecological processes can be sustained, and human well-being supported and improved (Foley et al. 2010).

Ecosystem services - The benefits people obtain from ecosystems, including provisioning services, such as food and water; regulating services such as the regulation of floods, drought, land degradation, and disease; supporting services such as soil formation and nutrient cycling; and cultural services such as recreational, spiritual, religious and other nonmaterial benefits (Hassan et al. 2005).

Mapping Ocean Wealth - A process to describe and quantify the natural benefits of the ocean to people. A process moving from broad global averages to specific local details, evaluating nature as an asset and incorporating its benefits into all coastal planning decisions (TNC 2014).

Marine Protected Area (MPA) - A clearly defined geographic space that is recognised, dedicated and managed through legal or other effective means to achieve the long-term conservation of nature with associated ecosystem services, heritage resources, First Nations cultural resources (Laffoley 2008).

Marine Spatial Planning (MSP) - A public process of analyzing and allocating the spatial and temporal distribution of human activities in marine areas to achieve ecological, economic and social objectives that have been specified through a political process (Ehler and Douvere 2009).

Marxan - Marxan is software that delivers decision support for conservation planning. It was designed to help inform the selection of new conservation areas for minimal cost, and facilitate the exploration of trade-offs between conservation and socio-economic objectives. Marxan can help set priorities for conservation action by highlighting those places that are likely to be important inclusions in an efficient reserve network. Marxan can also be employed as a tool for evaluating how well existing reserve networks achieve the goals of representativeness and comprehensiveness (Ball et al. 2009).

Stakeholder - All parties participating and engaged in the planning process including government agencies, marine sectors for uses and activities (e.g., aquaculture, conservation, energy, fisheries, transportation, tourism), and coastal communities.

Sustainable development - Development that meets the needs of the present without compromising the ability of future generations to meet their own needs. Sustainable development is a term that has been criticised as being ambiguous, and open to a range of interpretations, including contradictions. Sustainable development is intended to mean improving the quality of human life while living within the carrying capacity of supporting ecosystems (World Commission on Environment and Development 1987).

Sustainable harvest rate - The rate of harvest that is within an ecosystem's natural ability to recover and regenerate (Environment Canada 1995).

Sustainable use - Applicable only to renewable resources, and refers to using them at rates within their capacity for renewal. Minerals, oil, gas and coal are effectively nonrenewable and thus cannot be used sustainably. However, the length of time that these nonrenewable resources are available can be extended by recycling materials, using less of a resource to make a product, and switching to renewable substitutes (IUCN, UNEP and WWF 1991). The use of components of biological diversity in a way and at a





rate that does not lead to the long-term decline of biological diversity, thereby maintaining its potential to meet the needs and aspirations of present and future generations (CBD 1992).

Zoning - Method to delineate areas of the coastal and marine environment for specific activities in time and/or space (Agardy 2010).

9. References

- Abu Dhabi Declaration. 2014. Blue Economy. Summit 20 January 2014. United Arab Emirates. Unpublished report. 2 pp.
- Agardy, T. 2010a. Ocean Zoning is Coming! Ocean Zoning is Coming! Music to some ears, a fearsome sound to others. Breaking Waves: Ocean News. Available from http://thew2o.net/newsletter/world-ocean-observer-ocean-zoning
- Agardy, T. 2010b. Ocean Zoning: Making marine management more effective. Earthscan. London.
- Agostini, V.N., S.W. Margles, S.R. Schill, J.E. Knowles and R.J. Blyther. 2010. Marine zoning in Saint Kitts and Nevis: a path towards sustainable management of marine resources. The Nature Conservancy.
- Baldwin, K. 2012. Developing a framework for a comprehensive marine multi-use zoning plan for the Grenadine Islands. Unpublished report to Sustainable Grenadines Inc, St Vincent and the Grenadines. 129 pp.
- Ball, I.R., H.P. Possingham, and M. Watts. 2009. Marxan and relatives: software for spatial conservation prioritisation. In: Spatial conservation prioritisation: quantitative methods and computational tools. Eds Moilanen, A., K.A., Wilson and H.P. Possingham. Oxford University Press, Oxford, UK. p. 185-195
- British Columbia. 2014. BC Air Quality airsheds. Province of British Columbia. http://www.bcairquality.ca/airsheds/bc-airsheds.html. Accessed 24 July 2014.
- Convention on Biodiversity (CBD). 1992. United Nations.
- Day, J., Dudley, N., Hockings, M., Holmes, G., Laffoley, D., Stolton, S., and Wells, S. 2012. Guidelines for applying the IUCN Protected Area Management Categories to Marine Protected Areas. Gland, Switzerland, IUCN, 36 pp.
- Dudley, N. (Editor). 2008. Guidelines for applying Protected Area Management Categories. Gland, Switzerland. 106 pp.
- Eagle, J., Sanchirico, J.N., and Thompson, B.H. 2008. Ocean Zoning and Spatial Access Privileges: Rewriting the tragedy of the regulated ocean. N.Y.U. Environmental Law Journal. 17: 646-668.
- Edwards, S. 2008. Ocean zoning, first possession and Coasean contracts. Marine Policy 32(2008) 46-54.
- Ehler, C., and Douvere, F. 2007. Visions for a Sea Change. Report of the First International Workshop on Marine Spatial Planning. Intergovernmental Oceanographic Commission and Man and the Biosphere Programme. IOC Manual and Guides, 46: ICAM Dossier, 3. Paris.
- Ehler, C., and Douvere, F. 2009. Marine Spatial Planning: a step-by-step approach toward ecosystem-based management. Intergovernmental Oceanographic Commission and Man and the Biosphere Programme. IOC Manual and Guides No. 53. ICAM Dossier, 6. Paris.
- Environment Canada. 1995. Canadian Biodiversity Strategy. Canada's Response to the Convention on Biological Diversity.
- Foley, M.M., Halpern, B.S., Micheli, F., Armsby, M.H., Caldwel, M.R. et al. 2010. Guiding ecological principles for marine spatial planning. Marine Policy 34: 955-966.







- Hassan, R., Scholes, R. and Ash, N (Eds). 2005. Ecosystems and Human Well-Being: Current State and Trends: Findings of the Condition and Trends Working Group v. 1 (Millennium Ecosystem Assessment). Washington DC: Island Press.
- IPCC, Core Writing Team, Pachauri, R.K. and Reisinger, A (Eds). Contribution of Working Groups I, II and III to the Fourth Assessment Report of the Intergovernmental Panel on Climate Change. 2007. IPCC, Geneva, Switzerland, 104 pp.
- IUCN, UNEP, WWF. 1991. Caring for the Earth. A Strategy for Sustainable Living. Gland, Switzerland. 236 pp.
- Marine Planning Partnership. 2013. Draft zoning framework. Unpublished report to the Marine Planning Partnership for the North Pacific Coast. Victoria, BC.
- Nelson City Council. 2014. Airsheds What are they? New Zealand Government. http://nelson.govt.nz/environment/air-quality/air-monitoring/airsheds-in-nelson/. Accessed 23 July 2014.
- Norse, E.A. 2005. Ending the Range Wars on the Last Frontier: Zoning the Sea. *In* Marine Conservation Biology. Edited by E.A. Norse and L. B. Crowder. Island Press, Washington, DC. pp.422-443
- Seychelles 2013. Seychelles Concept Paper on the Blue Economy. September 2013. Unpublished report. 13 pp.
- Seychelles Statistical Bureau. 2013. Seychelles in Figures: 2012 -2013 Edition. Victoria, Mahe, Seychelles. 37 pp.
- The Nature Conservancy (TNC). 2009. Best Practices for Marine Spatial Planning: Advice from a workshop organized by The Nature Conservancy's Global Marine Team August 2009.
- The Nature Conservancy (TNC). 2014. Mapping ocean wealth.

 http://www.nature.org/ourinitiatives/habitats/oceanscoasts/mapping-ocean-wealth.xml. Accessed 23 July 2014.
- UNEP. 2013. Green Economy Defintion. http://www.unep.org/greeneconomy. Accessed 23 July 2014.
- Young, O.R. et al. 2007. Solving the crisis in ocean governance: place-based management of marine ecosystems. Environment. 49:20-32.
- World Commission on Environment and Development. 1987. Our common future. Oxford University Press, Oxford, 416 pages.

For more information about the Seychelles MSP Initiative:

Contact Iris Carolus, Seychelles MSP Coordinator

e-mail: carolusiris@yahoo.co.uk

Visit the Seychelles MSP Initiative website:

WWW.SEYCHELLESMARINESPATIALPLANNING.COM



